EXPLORING THE STORIES & PATTERNS BEHIND MELBOURNE STREET NAMES

Branding before we even knew it or

What street name clusters say about us

As a child growing up in a 1960s housing estate on the outskirts of Melbourne I would watch in excitement as new streets and courts were created seemingly overnight, and with them the skeletal wooden house frames that we would immediately transform into impromptu playgrounds. But what I found most intriguing about these newborn streets was the final, finishing touch – the arrival of a little van of men who would speedily erect the street signs, at last providing our 'playground' with a more official title.

These street names were ordinary enough on their own, but when seen in sets, a distinct theme would emerge. In the case of my immediate area there was a very distinct Anglo-Irish theme running through the street names; I lived on McAuley while my friends were on McCrae. It never dawned on me that the answer lay on the 'big house on the hill' – the huge hilltop convent that overlooked our suburb. It was from their land that the entire estate had been subdivided many years before. With the process of carving up the land came the process of naming, and so it was that my neighbourhood streets were named after the Catholic nuns from the convent. Once I learnt of this historical lineage, the area suddenly seemed to don an alternative identity, one that offered a richer and deeper story than what I had assumed was just a random selection of names.

The story of my suburb gave some meaning and a sense of continuity to those words on the street signs. This narrative grew out of an authentic source—real people, real names and above all, a real provenance.

observer begins to see curious patterns emerge – thematic clusters - developed to bring sets of streets together under a single concept. Individual street names, meaning nothing when read individually, are in fact composite parts of these larger narratives. The themes underlying these clusters are rich and varied – from the expansive Camelot theme running across 38 streets in Glen Waverley, right which features 16 Beatles-themed streets.

Naming something is a way of telling its story. Like many old adages, the phrase 'to name is to own' carries more than an ounce of truth and helps to explain why marketers feverishly appropriate our popular phrases, words and songs. They are more than aware that naming brings with it values and perceptions. Naming the streets of an estate under an overarching concept unites that which was divided, presenting a convenient form of packaging the real estate for easy consumption. Buying into an idea is much more palatable than negotiating with the unknown.

The naming of new estates is now a very considered decision and often used as a promotional tool by development companies and their marketing agencies. As one developer noted of a new Bundoora estate, 'The names weren't about what was already there. They were more about what we were going to create'.

Although aspirational street naming is nothing new, the target of this aspiration has changed. Viewed chronologically, street naming experienced a set of three distinct periods. It began with a British, imperial and aristocratic tone; transitioned into a more Australian, civic and nationalistic form; then finally focussed on marketing, aspirational and pop-cultural references. But whether for God, king and country or a popular TV show, the naming of new residential areas is about 'selling a promise of a particular kind of utopia to a targeted demographic²

Looking across any metropolitan map of Melbourne, the careful through to the Strawberry Fields estate in Narre Warren South estate

neighbours

As if to exemplify just how typical these clusters are across the Australian suburban experience, PinOak Court, better known as Ramsey Street, where the TV series Neiahbours is filmed, is one in a set of courts named after timber producing trees (PinOak Crt, Manna Gum Court, White Ash Court etc).

The aspiration for an inner urban experience has given rise to one of the oddest forms of clusters there is – the 'mini-melbourne' cluster. These feature a gridded network of streets whose names playfully mimic those of the central business district (Flinders, Collins, Bourke etc).

And so it is that in places as far afield as Red Hill, Hastings, Thornbury or Mentone, one can stand at the intersection of these familiar streets and have an 'alter-urban' experience – a quieter, suburban facsimile of its city counterpart. Urban in name only.

So what do these clusters say about us and our environment? Clustered street naming represents an early form of branding. So early, in fact, that it was not so much imposed upon our urban landscape as interwoven into how we perceive our cities and suburbs. Each thematic cluster brings with it the aspects we associate with our contemporary notion of branding – a distinct persona, a notional identity and a specific set of (usually desirable) values. More than just a form of navigation, they are a tool of identity.

This form of branding could be considered vernacular in that clusters are often tied in with local references and languages – such as the the nest of 14 streets in Berwick named after Essendon football players from the 1980s³. Such local references offer unique insights such as the aviation-themed Burwood (Boeing Crt, Dehavilland Ave, Ansett Cres etc) or the golf course-themed Kingsbury (Bunker Ave, Driver St, Wedge St, Flag St, Green Ave, The Fairway, Tee St, etc). Others express their parochial aspirations through seeking to be a part of a wider theme, such as the 41 streets that radiate from Waverley Park, all named after international stadiums. Other clusters appear completely whimsical, such as the Ancient Greek zone of Doncaster (Andromeda Way, Artemis Crt, Olympus Drv, Antigone Crt etc).

So common are these themed clusters that entire tracts of the city and suburbia are transformed into dense patterns. The flat housing estate of Lynbrook offers a staggering 77 streets named after writers (dwarfing

Future suburbs

Wisteria Lane in the outer-western Melbourne suburb of Caroline Springs not only mirrors the renowned street in the hit American TV series Desperate Housewives but takes the notion of themed clusters one step further. It offers a set of eleven houses architecturally designed to perfectly mimic those on the Universal Film Studios lot. Each house is named after the characters from the series - the Susan and the Bree are smaller than the Gabrielle (303sq m) while the Lynette sits on the biggest parcel of land.

the renowned literary cluster in Elwood) while in Avondale Heights the Hundred Years' War between France and England is playfully re-enacted with 24 French streets facing off against 23 English streets, all referring to the period.

In an age where cities are conspicuously branding themselves in an attempt to muster a collective sense of self⁴ these vernacular or localised identities are often overlooked as a source of defining our sense of self and place.

In direct discussions with those living within clusters, many residents were not only aware of the street naming theme area but thought that it added to a sense of community. It influenced our decision to live here... I like the fact that it's part of a theme, it gives it a village feel'.⁵

Others saw a link between the cluster and the persona of the area and its residents; 'When we first moved in, it was quiet so the (literary) theme suited. It was more of an artsy area then with interesting characters so it was a good fit'.6

Stories transform and add meaning to a place. The power of a story is amplified by its intimacy and its direct connection. The names we give things deeply influence such stories, particularly when they are from the very streets that surround us.

Our ability to read and uncover the stories and patterns within clusters could not be better timed. Just as the city planners and developers looked down upon their early maps showing wide open expanses ready to have their identities forged through naming, we now look upon our cities through a similar viewpoint – from above. Thanks to the unlikely hand of technology, the silent connections and stories that underly clusters are now more apparent than ever to the viewer. Advancements such as Google Maps show us our cities topographically, viewed aerially rather than along a common horizon.

Naming is the basis of clusters. This makes them well suited to current and future ways of looking at our cities. The immediate method of locating anything — a place, a person, a restaurant menu, medical conditions — is by its name. It is the language of the online search engine, ensuring connections are made (or not) simply by using this one central criterion, the name. All of this has made the ownership of names highly commodified. Even the term used to describe this, 'name real estate', reflects the process of subdividing up both our environment as well as our language.

Rather than just walking us through the narrative footprints of history, street name clusters gesture to future readings of our cities — an individualised experience made up of endless connections and patterns of information, all located by name and viewed from the god-like perspective of the satellite. In an age where people are intrigued by sharing and visualising information, the reading of clusters offers something particularly valuable — a whole new way of seeing what we thought was familiar.

Stephen Banham April 2013

- Peter Howden, Land Manager of development company Australand.
- 2. Costello. M, 'A road by any other name', *The Age*, 20 June 2009.
- 3. This cluster is more likely to have been the result of a personal interest on the part of the developer rather than a deliberate and well-considered marketing strategy.
- 4. Much recent effort has been put into unifying the many Melbourne branding identities.
- 5. Door-to-door interviews in the Elwood 'literary cluster'. 24 March 2013.
- 6. ibid.

Dial-a-cluster

Themed clusters can now be added to the experience of online maps, offering the viewer a huge array of stories spanning whole parts of the suburban landscape. In a limited capacity, this is already being done. The Dresden Stadtplan Project is an online mapping of the ancient German city whereby the thematic basis of street names can be 'dialed up' under subjects such as art, sport et cetera, unearthing intricate patterns of naming across the entire city. stadtplan.dresden.de

Elwood

Addison St Austin Ave Blessington St Blessington Wy **Browning St** Burns St Byron St Chaucer St Coleridge St Cowper St Daley St Dickens St Dryden St Goldsmith St Herbert St Lawson St Lindsay St Lytton St McCrae St Meredith St Milton St Mitford St Moore St Poets Grv Rosetti Lne Ruskin St Scott St Shakespeare Grv Shelley St Southey St Spenser St Tennyson St Thackeray St Wordsworth St





Lynbrook

Amy Mack Wlk Astley Wynd Banjo Circuit Baynton Cr Bingham Rse Boldrewood Plc Bonwick Cls Boothby Ter Brady Cls Brindabella Way **Buckley Way** Bushman Way Campion Wlk Carboni Crs Cato Parkway Charlwood Cls Chauncy Way Cilento Crs Cottrell Plc Culotta Lne Cusack Way Darcy Niland Crs Dennis Cls Devaney Ave Durack Ave **Dutton Cls** Dyson Drv Eldershaw Drv Elliott Pde Ethel Turner Plc Evans Rd Forbes Ave Franklin Prd Gilmore Crs Gumnut Lne Hal Porter Ter Hanrahan Wynd Harford Cls Harris St

Hasluck Cr Henning Ave Henry Lawson Drv Henry Lawson Drv Hopegood Plc Hutchinson Drv Kingsley Crt Lindsay Crs Litchfield Way Lockwood Rise Louise Mack Wlk Lower Mews Macleod Way Matilda Crt May Gibbs Crs Morrant Mews Morris West Ct O'Dowd Plc O'Reilly Crs Paterson Dvr Pedley Way Penton Way Pitt Lne Prichard Ave Ronans Ret Rowcroft Ave Rudd Crt Slessor Ave Tennant Crt Thiele Cr Tranter Sqr Upfield Wlk Wallaby Wllk Waltzing Drv

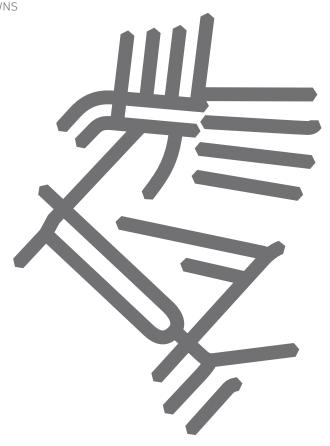


Berwick

(Alan) Ezard Cls
(Billy) Duckworth Cls
(Garry) Foulds Crt
(Frank) Dunnell Rse
(Glenn) Hawker Gd
(Jack) Clark Crt
(Ken) Mansfield St
(Kevin) Walsh Ret
(Merv) Neagle Mews
(Paul) Van Der Haar Ave
(Shane) Heard Cls
(Simon) Madden Ret
(Terry/Neale) Daniher Cls
(Tim) Watson Gd

Reservoir

Acheron Ave Barwon Ave Bendigo St Charlton Crs Erskine Ave Genoa Ave Gisborne Crs Goulburn Ave Keilor Ave Kerang Ave Kilmore Ave Kyneton Ave Loddon Ave McIvor St Nicholson Ave Rubicon St Tambo Ave Wilkinson St Wimmera Ave Yarra Ave



STREET ELIZABETH 0353 0357 1333 N334 BOL ONSOA 708/20 377 326 338 3390 STREET 68:00 362.00 122:4 SIIN 36.5 B 3438.0" * 135 W A: 308 5, 10 G 0.05 126 AZ 163.9" MSNO 165.4



MINI MELBOURNES















Cheltenham

Bourke St Collins St Elizabeth St Flinders St Franklin St Latrobe St Russell St Spencer St Swanson St William St

Bulleen

Bourke St Collins St Elizabeth St Flinders St Latrobe St Russell St Spencer St Spring St Swanson St Victoria St William St

Coburg

Abeckett St Bourke St Collins St Flinders St Lonsdale St

Essendon

Collins St King St Queen St Spencer St William St

Red Hill

Bourke Rd Collins St Elizabeth Rd Flinders Rd William Rd

Taylors Hill

Bank Plc Church Ave Collins St Faraday Way Flagstaff Way Flinders St Johnston Way Latrobe Ter Lygon Plc Swanson Crt Treasury Plc University Drv

Hastings

Elizabeth St Flinders Rd King St Queen St Spring St Victoria St



Taylors Hill

Argyle Way Batman Crc Beaufort Pde Bennelong Crt Birchgrove Way Bond St Bondi Lne **Botany Lne** Bronte Way Clarence Way Coogee Drv Cottlesloe Pde Cremorne Grv Cronulla Way Cumberland Grv Darlinghurst Plc Double Bay Drv Druitt Plc Drummoyne Tce Edgecliff Cls George St Kent Plc Kingston Drv Kirribili Blv Liverpool Drv Manly Crt Murray Plc Pitt St Pyrmont Tce Rushcutter Plc Sydney Grv Ultimo Wlk Vaucluse Bld Wakefield Rd Woollahra Pd Woolwich Plc

Mulgrave

Bolton Drv Brunton Crs Centurion Crt Cooley Lne Derby Plc **Dudley Crt Edgbaston Way** Elland Plc Ellis Park Ave **Exhibition Drv** Gipps Crt Heytesbury Plc Lansdowne Circ Liberty Plc Linton Plc Liverpool St Lords Ave Macaulay Plc Malone Grv Manchester Plc Marylebone Drv Mills Crt Newport Drv Notre Dame Pde Nowlan St Old Trafford Way Padey Drv Pinto Plc Quay Plc Selhurst Park Rd Sir Kenneth Luke Blvd Southampton Drv St Jakob Crt St James Park Drv Stadium Circ Tivoli Rd Tottenham Gve Trentbridge Rd Tusmore Pce Unley Pce

Waverley Park Drv





NUMBERS



Parkdale

First St Second St Third St Fourth St Fifth St Sixth St Seventh St Eighth St



Warrandyte

First St Second St Third St



Black Rock

First St Second St Third St Fourth St Fifth St

Hassett Crt

Hughes Rd

Lawry Crt

Trott Plc

Yallop Ct

Murdoch Crt

Simpson Plc

Woodfull Crt



Moorabbin

First Ave Second Ave Third St



Brunswick

First Ave Second Ave Third Ave Fourth Ave Fifth Ave



Springvale

First Ave Second Ave Third Drv Fourth Dry Fifth Rd Sixth Ave Seventh Ave Eighth Rd Ninth Ave Tenth Ave

SPORT



SPORTSPEOPLE

Wheelers Hill

Buxton Crt Clarke Crt Cuthbert Crt Draper St Freeman St Garrick Crt Landy Crt Strickland Drv



CRICKETERS

Keilor East

Armstrong Cls Benaud Cls Border Dr Bradman Blv Chappell PI Collins Cls Darling Cls Harvey Crt



FISHING

Warburton

Anglers Drv Callop St Carp St Golden Perch Ave Rainbow Trout Ave

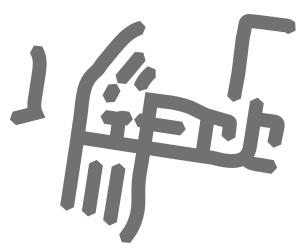


GOLF

Kingsbury

Bunker Ave Club Ave Driver St Eagle Ave Flag St Golf Ave Green Ave Link St

Niblick St Stymie St Tee St The Fairway Wedge St



Narre Warren

STRAWBERRY FIELDS ESTATE

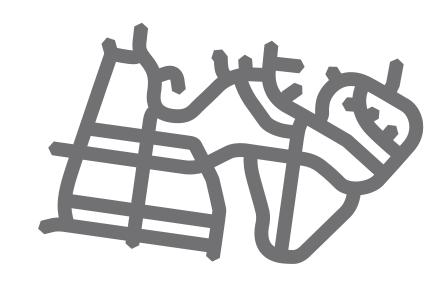
Abbey Rd Beethoven Drv Blue Jay Crt **Bungalow Lne** Chain Crt Cotton Field Way Harrington Drv Jude Plc Lennon Crt Liverpool Crt Longfield Way McCartney Drv Norwegian Way Rigby Crt Ringo Plc Tangerine Drv

Glen Waverley

Armour CI Avalon Ave Banner Crt Camelot Dr Castle CI Champion Crs Chivalry Ave Courage Crt Crusader Crs Dinadan Crt Excalibur Ave Galahad Crs Gareth Crt Garwain Pde Gauntlet Ave Grail Crt Guinevere Pde Hector Crt Herald Crt Jousting Pl King Arthur Dr Knights Dr Lancelot Crs Le Fey Crt Legend Ave Morgan Cls Percivale Ave Plume Crt Quest Crt Rampart Ave Sagramore Crt Shalott Cls Shield Crt Spear Crt Squire Crt Tristram Crt Valiant Crt Vigil Ave







Rowville

Bonaparte Plc Crimea Cls Emperor Plc Napoleon Rd Waterloo Plc Josephine Cls Karoo Rd Boradino Plc Longwood Cls St. Helena Plc Jenna Crt Blackwood Park Rd

Avondale Heights

Asti Crt
Bordeaux St
Bordeaux St
Camille Crt
Cannes Ave
Canres Ave
Caprice Crs
Chantilly Ave
Charmaine Ave
Charmaine Ave
Madeleine Crt

THE FRENCH

Menton Crt

Orleans Rd

Orleans Rd

Riviera Rd

Riviera St

Monte Carlo Drv

Montpellier Drv

Montpellier Dry

Saint Agnes Crt

Saint Raphael St

San Remo Drv

Venice Crt

Avalon Crt
Black Crt
Bolton Crt
Brighton Crt
Browning Crs
Clive Crt
Cortina Pl
Essex Crt
Hanover Crt
Karen Crt
Kent Crt
Kindale Crt

THE ENGLISH

Lisa Crt
Michel Crt
Oakley Drv
Parr Crt
Peerless Crt
Rowe Crt
Shane Crt
Somers Crt
Suda Crt
Tyrone Crt
Warrick Crt
Windsor Drv

City of Signs

Graeme Davison

Melbourne, a city of suburbs, is also a city of signs. Sprawling across an immense saucer of gently undulating countryside, it lacks the dramatic topography of Sydney's rocks and harbours and the glaring social contrasts of some European and American cities. Its wide open spaces cry out to be bounded, named, signed.

When the British came, they imposed a grid, a plan well suited to the purposes of land speculators and businessmen. 'The arithmetical cast of mind that characterised Melbourne's capitalists was already a spatial matter of fact', Paul Carter observes.¹ With blocks and subdivisions of uniform dimensions, you could easily count your way across the town. Its north-south east-west orientation made it easy to navigate. But it took twelve years before the authorities, heeding 'the inconvenience not infrequently experienced (more particularly by strangers) in ascertaining the names of the various streets', decided to erect painted signs at each intersection ²

If navigation was the only problem it might have adopted the rational and democratic American method, first used in Philadelphia, of naming streets by number, First, Second, Third Street, etc.³ But in giving proper names to their towns, suburbs and streets, and erecting signs to display them, Melburnians were also making themselves at home. 'Names are important in crystalising identity', writes Kevin Lynch in his classic The Image of the City (1959).⁴ If the names happen to offer clues to the location (North Street, Hillside Crescent) or form part of a cluster of names (Chestnut Street, Oak Street, Cedar Street), their value in structuring and familiarising the environment is enhanced. This is even more so when the names evoke feelings of nostalgia, hero-worship, patriotism or domestic charm. In surveying the street names of Melbourne, on the lookout for clusters of significance, we gain an insight into the changing identity of the city itself.

'In the early days of Melbourne streets were laid out by Government officials and their names had to be approved by those in authority', local historian A.W. Greig noted in 1924. In 1837 New South Wales Governor Sir Richard Bourke visited the new settlement. 'Sir Richard Bourke came early one morning into my tent and gave me a list of the names of the streets', surveyor Robert Hoddle recalled.⁵ Bourke's list did not survive, leaving later historians to speculate on his reasoning.⁶ From south to north, the sequence represented successive stages in the foundation of the city from the first explorer (Flinders), through the abortive first settlement at Sorrento (Collins), the first permanent town (Bourke himself) to the first local administrator, police magistrate William Lonsdale. Lieutentant Governor Charles LaTrobe followed later. Less obvious was the logic for naming the streets running west to east. Bourke, a representative of the new Whig administration of Lord Melbourne, honoured four of his patrons, Earl Spencer, leader of the Whigs in the House of Lords, his successor Lord John Russell, Thomas Spring-Rice, Secretary for the Colonies, and his permanent head, Sir James Stephen. (Stephen Street, notorious as the centre of the city's vice trade, was cleaned up for the I880 International Exhibition and renamed Exhibition Street). 'I had the satisfaction of affixing Whig names in the bush', Bourke reported to his son.⁷

Generations of Melburnians have learned to chant the rhythmic sequence King William / Queen Elizabeth / Swanston Russell / Exhibition Spring. But the King was probably not William IV, already honoured by William Street, but Philip Parker King who accompanied Bourke to Port Phillip, and the Elizabeth was probably not the famous English monarch, but Sir Richard Bourke's wife Elizabeth. Captain Swanston, the business brain behind the Port Phillip Association, got the nod ahead of the more disreputable John Batman and John Pascoe Fawkner. Lonsdale remained determined to keep the naming of streets under tight government control. 'I have had some difficulty to

prevent their naming them themselves', he explained in recommending the adoption of the prefix 'little' for the lanes between *Bourke, Collins* and *Flinders* streets.⁸

When the time came for Hoddle to survey the first extension of the city, Carlton, he chose names with aristocratic and colonial, rather than party associations. Elgin Street is not named after the stealer of the 'Marbles', but his son, Governor-General of Lower Canada, while Canning is not the famous Foreign Minister, George Canning, but his son, first Governor-General of India. By the mid 1850s, gold rush democracy and the sheer pressure of population had broken the government's tight control over the process of street naming. In 1854, when Melbourne received word of the British victory in the Battle of Alma, a turning point in the Crimean campaign, Thomas Earles, a St Kilda tailor and friend of the fallen hero Colonel Gould, painted the words 'Alma Street' on the side of his shop. The Lands Department not only ratified the name, but also extended the plan to create a little Crimean Peninsula defined by Inkerman, Balaclava, Malakoff, Sebastopol and Nightingale Streets. In 1857 a heated debate on St. Kilda Council resulted in Elwood being named for British poets and writers (including the colonial poets Kendall and Gordon) rather than British and Australian statesmen.⁹ Literary men (seldom women) are also honoured in poets' corners of Canterbury, Moonee Ponds and Heidelberg.

In the I88Os landboom naming streets became part of the boomers' stock in trade. Sometimes, as in Northcote and Kew, where streets were named after English politicians, the appeal was patriotic. Sometimes it was scenic. Elwood and Aspendale, low lying suburbs carved out of swamps, highlighted their proximity to the open sea with names like Wave, Foam, Beach, Spray, Tide, Ebb, Dolphin and Ozone. Later, North Balwyn, the dress-circle suburb for Melbourne's nouveau riche, celebrated its topographical, as well as social, elevation with a row of streets entitled Mountain View, River View,

City View, Long View, High View, Belle Vue and Bon Vue. The ostentatious use of distinguished English place names (Windsor, St George, Albany) was often code for the Anglo-Saxon Protestant character of a suburb. The counties most frequently found in clusters of Melbourne street names (Surrey, Sussex, Kent, Essex) are those from which many Victorian colonists originated; their Irish counterparts (Mayo, Munster, Clare) seldom appear on the suburban map, and never in clusters. Many of the landboomers were Wowsers, and their zeal to sell land was often coupled with a desire to promote domestic virtue. English-inspired street names clustered in suburbs like Camberwell, Canterbury, Surrey Hills and Mont Albert, the heart of Melbourne's 'Bible Belt', where English-inspired domestic architecture, Protestant churches, deciduous trees and sleepy Sundays evoked an aura of unctuous rectitude.

The boom and bust of the I88Os and 9Os coincided with the high noon of the British Empire. The 1885 Sudan crisis, when British General Gordon was martyred at Khartoum, produced clusters of Gordon, Soudan and Khartoum Streets in East St Kilda, West Footscray and Coburg. The Boer War, an inglorious guerrilla campaign coming at the end of the depression left a fainter imprint. By contrast, memories of the Great War are etched deep into the namescape of the city. In 1914 Richmond councillors dismissed a demand from the Burnley Progress Association to expunge Hamburg, Berlin and Frankfurt streets from the local map as 'childish'. 13 But two years later, as Australian losses on the Western Front mounted, they vowed to abolish all German street names 'with a view to applying in their stead such names as Anzac Avenue, Gallipoli parade, and others likely to be generally approved of.' 14 Neighbouring Hawthorn changed Weinberg to Wattle and Hildebrandt to Hilda Street as a step towards 'eliminat[ing] everything German from the municipality'. 15 New suburbs showed their colours by dedicating whole estates to the commemoration of epic

battles, generals, political leaders and the collective heroism of the mighty dead. Box Hill led the way in 1916 with streets named for the heroes of the hour–generals *Kitchener*, *Haig*, *Foch*, and *Birdwood*, admiral *Jellicoe* and British prime minister *Asquith*. ¹⁶

In naming their new suburbs and streets, the colonists were often obliterating traces of the original inhabitants. While the pre-European names of local geographical features survived in the titles of some suburbs (Prahran, Toorak, Boroondara, Banyule, Maribyrnong), they seldom appeared in clusters of street names until local councils began to encourage their restoration in the mid-twentieth century. In 1885 the Melbourne Directory listed only a handful of Aboriginal street names, many interestingly concentrated in Prahran and Toorak (Kooyong, Orrong, Neerim, Warragul, Mernda Roads, for example), where missionary George Langhorne seems to have fostered their use. 17 In the 1920s Australian nationalists began to promote 'native names' in preference English ones. A resident of Sunshine, home of the famous Sunshine harvester and a model of 'native industry', objected to the 'peculiar nomenclature' of its streets. 'Sunshine could place its name on the scroll of fame by scrapping all our present street titles and substituting native ones', he declared. 'How much more distinctive would Mia Mia Street be than Hampshire road and Gunyah would prove more acceptable than Devonshire.' 18

Unwittingly, he had opened an old wound. Before it became Sunshine, an old-timer explained, the area had been known as Albion, the ancient name of England bestowed by the suburb's founders 'with a view to founding a settlement where there would be no cause for sectarian strife. Their motto was "No Irish need apply". "9 There was still some resistance to the introduction of Aboriginal street names ostensibly on aesthetic grounds. Some of them are not too nice sounding, one resident observed. One Sunshine kept its English county names and it was not until

the I96Os that significant clusters of Aboriginal street names appeared in places like Notting Hill, Noble Park, Eltham, Karingal and Wantirna, where low-slung ranch houses set among eucalypts along meandering drives and cul-de-sacs express a desire to inhabit the Australian bush rather than subdue it.²¹

Until the I96Os, suburban development was largely a small-scale affair. The average developer may not have been over-endowed with imagination when it came to naming streets. 'It is hard to award the palm for originality in street naming', A.W. Greig observed in I94I. 'Hundreds of names evolved from the inner consciousness of land vendors, trusting in the inspiration of the moment.' ²² The historian seeking the origins of Sunshine's *Una, Dorothy* and *Alice* Streets, or Oak Park's *John, Gregory, Ethel* and *Margaret* Streets, probably need look no farther than the developer's family tree. With streets, as with ships, women's given names seem to outnumber men's, evidence perhaps of a quiet strain of chivalry running beneath the surface of suburban life.

The few large-scale builders, like the Victorian Housing Commission, had the opportunity to develop more ambitious naming schemes. Richmond Council welcomed a proposal to honour the heroes of Tobruk in the Housing Commission estate on the old Richmond racecourse, but a narrower patriotism eventually prevailed when the streets were named after local councillors. Meanwhile the Commission had dedicated streets on its West Heidelberg estate to battles in both the European and Pacific theatres. When the area was selected as the site for the I956 Olympic Games Village, nobody considered the potential embarrassment of requiring German athletes to live on *Tobruk* Street, Japanese on *Lae* Street or Italians on *Bardia* Street.²³

After the Games were over, the Commission decided to honour Australia's heroes with streets on its new estate at Broadmeadows. *Fraser, Rose,* and

Leech Courts honour swimming stars, Dawn Fraser, Murray Rose and Faith Leech, while Lorraine Crescent honours 400 metre champion Lorraine Crapp, sparing locals the shame of living on Crapp Street.²⁴

The cycle of commemoration rolls on. In 1970, Australia marked the bicentennial of the first act of British colonisation, James Cook's possession of New South Wales. Developer A.V Jennings launched Endeavour Hills, an entire suburb orchestrated around the theme of British exploration. Cook and eighty members of his crew, together with a pantheon of other notable explorers such as Flinders, Bass, Mitchell, Hovell (though not Hume), Fawkner (but not Batman), give their names to its streets, the most illustrious to the arterial drives that link the estate. the more humble to its court and cul-de-sacs ²⁵ Not one of these heroes is a woman. Not one is an Aborigine. It is unlikely that even a decade later such a scheme could have been ratified without objection. Nowadays, many Melbourne municipalities follow street-naming protocols designed to redress the prejudices of the past, and to ensure that the streetscapes of the future honour a more generous vision of who we are.


Meanwhile, many Melburnians inhabit villages of memory denoted by clusters of names unrecognised by all but a few of their residents. The tide of history has washed over them, extinguishing the imperial, tribal, sectarian, family and political loyalties that created them. Who now knows, or cares, about the Whig aristocrats, the British generals and politicians. the landboomers and local councillors for whom our streets are named? Yet the names we give our places are a window into the past, and knowledge of their clustering may foster a sense of connection to the land and to each other in the present, as well as in the past.

Graeme Davison is Emeritus Professor of History at Monash University.

His publications on the history of Melbourne include The Rise and Fall of Marvellous Melbourne (1978 and 2004), Melbourne on Foot (1980), The Outcasts of Melbourne (1984). Car Wars (2004). University Unlimited: The Monash Story (2012) and Trendyville: The Battle for Australia's Inner Cities (forthcoming 2013).

- I Paul Carter, The Road to Botany Bay: An Exploration of Landscape and History, Knopf, New York 1988, p. 212.
- 2 Robyn Annear, Bearbrass Imaginina Early Melbourne, Mandarin, Melbourne 1995 n 35
- 3 Witold Rybczynski, City Life, Simon and Schuster, New York 1995, pp. 73-77.
- 4 Kevin Lynch, The Image of the City, MIT Press, Boston 1960, p. 108.
- 5 A.W. Greig, 'Melbourne Street Names, Argus 23 January 1926,
- 6 For a summary, see Historical Records of Victoria, Foundation Series, vol. 3, The Early Development of Melbourne, edited by Michael Cannon, Victorian Government Printing Office, Melbourne 1984, p. 39.
- 7 Quoted in James Boyce, 1835: The Founding 18 Sunshine Advocate, 2 August 1924. of Melbourne & the Conquest of Australia, Black Inc, Melbourne 2011, p. 148.
- 8 William Lonsdale to Col. Sec., I3 December 1838, Historical Records of Victoria, vol. 3, p. 40.
- 9 J.B Cooper, A History of St Kilda, vol. I, Printers Proprietary Limited, Melbourne 1931, pp. 94-IOO.
- IO For an example of place-name analysis see James Jupp, 'Migration from London and the South East' in James Jupp (ed.), The Australian People. An Encyclopedia of the Nation, its Peoples and their Origins, Angus and Robertson, Sydney 1988, p. 395.
- II Michael Cannon, The Landboomers, Melbourne University Press, Melbouren 196. passim, ; Graeme Davison, The Rise and Fall of Marvellous Melbourne, Melbourne University Press, Carlton 1978, revised edition 2004, pp.215-16.

- 12 Compare Chris McConville, 'At Home with Sandy Stone: Conserving Camberwell' in John Rickard and Peter Spearritt (eds). Packaging the Past, Australian Historical Studies, vol. 24, no. 96, April 1991, pp. 88-IOI.
- 13 Zeehan and Dundas Herald, I October 1914. .
- 14 Argus 16 February 1916.
- 15 Hawthorn. Kew and Camberwell Citizen, 12 May 1916.
- 16 Andrew Lemon, Box Hill, Lothian Melbourne
- 17 Ian D Clark and Laura Kostanski, An Indiaenous History of Stonnington: A Report to the City of Stonnington, School of Business, University of Ballarat 2006, pp. 23-26.
- 19 Ibid., 16 August 1924.
- 20 Ibid., 24 August 1924.
- 21 See for example the clusters at Melways Map references 22 D3, 63 E9, 89 D-H 5-IO, 71 8B. On native vegetation see Sally Wilde, City of Monash Environmental History, 1996. pp. 94-IOI
- 22 A.W. Greig, 'Melbourne has a Street Lore of its Own', Argus, 12 April 1941
- 23 Graeme Davison, 'Welcoming the World: The 1956 Olympic Games and the Re-presentation of Melbourne', Australian Historical Studies, vol. 28, no IO9, October
- 24 Andrew Lemon, Broadmeadows: A Forgotten History, Hargreen Melbourne 1982, p. 200.
- 25 http://caseycardinialinkstoourpast.blogspot com.au/2008/07/endeavour-hills.html



Above

Thirty years after land boomers named this cluster of streets after Chancellor Bismarck, Australia was at war with Germany, Patriots demanded the obliteration of Surrey Hills' 'Little Germany'. Bismarck Avenue and Friedrichsruh Street, named after Bismarck's palace, disappeared, although Varzin Avenue, named after his birtholace, mysteriously survived.

Image courtesy of State Library of Victoria





Above

Captain James Cook, hero of oceanic exploration, surveys the coastline of Melbourne's seemingly limitless suburbs. Endeavour Hills, named in the bicentennial year of Cook's most famous voyage, 1970, would become the site for Melbourne's most ambitious venture in thematic street-naming. Every member of the Endeavour's crew, from captain to cabin boy, had a street named after him.

Image courtesy of City of Berwick

Right

In 1974 Victorian premier Rupert Hamer and Berwick Mayor Cr John Thomas officially name the suburb Endeavour Hills under the benevolent gaze of the great navigator.

Image courtesy of City of Berwick

62	63	2	65	96	57	8	0	0	-	2	U	4	5	6	7	8	9	50	
62 50	50	50	50	50	50	50	50	50	50	50	50	50	5	50	50'	50'	50	50	50
1			EL	IZA	1BE	TH	,	-	9	11				7.5%	CONSDALE (20) 20 (20) (23) (23) (23) (23) (23) (23) (23) (23	- //	0.		10'
7	50'	50'	50	50'	50'	50'	50'	40'	\$ 1	40	0174	1	0217	40.	8	~213	,		252
	8 152	153	154	155	156	50 157	120'	159	Be	3 12	0'	1	20	50	100	122).	12	0251
100 10			1000		10000				JUE	50	5 176		710	50	SW	215			250
	16	2	16	16	16	16	161	16	JAG	52	5 7		709	50	02	312.			249
5	67	6	55	4	w'	2	50'	0		7' 45	7 178	50 57	208	57	1 SE	1.17			748
17	50	30	00	30	163 50 TR	PEE	T	*	300	40' 50' 50' 457 4 61' 180 181 182 183 18.	30 3	5015 501 204 203 202 201 700 50 50 50	520	7727	2 183	. 120	2	413 463 MAS	20
9	00 00 00 00	35/1)	(1	gl /2	077"	100	18'	13511	1	130	200	3	20/20	25	10	3/50	2.	1	7 246
	T	X	1/50	8:5/2		10:	36	33	10	180	1		26/2/	1.00	3:	219	1	1	3
TOVILL	0	7	2:15	134/		1200	500	7	1.00	181	1	7	77	1	180	1220	+	2	-
11/2	0		0/2	33/1		//38	0	1	1.00	182	+	04/2	100		्युं	1221	+	1	23.
3/17	1.00	~ /	1.0	32	T	130	0		00.	183	+	03/-	18	1	53	3	1	43/	03.
3	1/2	63/3	3.	131	1	14	1.00	1	3 6	8	+	202/	8	153	15/2	7		242	53
1	9	10	130	3	1	0/14	1.00	100	100			105	3	to	12/2	1	17	2	1
	3 3	10	129	7	-		1.00	100	5/18		200	300	7	10	3	1	140	, 9	
0.00	1	100	128	1	1/12		27	12	81/9	1	199	50	1	a.	25		/23	3	
82	SM17 00 00 00 00 00 00 00 00 00 00 00 00 00	100	127	+	STR 142 143 144 1450 146	218- \\\ \(\) \ \ \ \ \ \ \ \ \ \ \ \ \	14	152	7/18	1	198	3	45	G.	226	1	9/23	3	Sta
10	1/3	500	75	+	44	30	T	2 3	30	1	197	5	130	1 5	227	1	8/2	3/7	7/0
	162	7/12	0	1	4570	50	ta	3 8	00		13	3	7/3	72	1	-	37/-	33	18.
1	e.T.	100	3.		146	1/2	10.	130			6	10	53	8/22	1	8	3 4	1/	53

Cluster: Exploring the stories and patterns behind Melbourne street names

Curated by Stephen Banham

From 30 April to 30 July 2013

City Gallery Melbourne Town Hall

melbourne.vic.gov.au/citygallery





Thanks to Emeritus Professor Graeme Davison for his infinite and scholarly knowledge of Melbourne; Sophie Cunningham for her opening remarks; Design assistant Lan Huang; Research assistants Phoebe Kelloway, Lucia Alvarado Sahli and James Crafti; Louis Porter for the wonderful photography and Nick Gadd for text editing. Thanks also to the City of Melbourne Art and Heritage Collection, Arts and Culture Branch, City of Melbourne.

And finally a very special thanks to Christine Eid

for her infinite patience with my endless pointing out of new street name clusters.

ISBN 978-I-74250-96I-7

Pages 12 and 13

The Famous Mount Eagle Estate, East Kew Subdivision Poster (detail)

Haase & Sons. 1920s Image courtesy of State Library of Victoria

Inside front cover

Intersection of Flinders and Swanston Streets, Bulleen (detail) 16x20" pigment print Louis Porter (b.1977) City of Melbourne Art

Louis Porter (b.1977) (detail)

City of Melbourne Art enand Heritage Collection City of Melbourne Art and Heritage Collection

Inside back cover

Street sign, Flinders Street, in use until the late 1990s made by City of Melbourne (detail) enamelled metal